NEED HELP?

For more information on routes, services, payment options and more:

> **VISIT** mvta.com

CALL 952-882-7500

EMAIL

mvta@mvta.com

MVTA's offices are staffed from 8 AM to 4:30 PM, Monday - Friday, except holidays.

TTY: 711 - Minnesota Relay (Hearing Impaired) MVTA Lost & Found: 952-882-7500

Language Translation



La información del autobús está disponible en varios idiomas desde mvta.com tanto en el escritorio (esquina superior derecha de la página web) como en las plataformas móviles (en el menú desplegable).

Macluumaadka baska waxaa laga heli karaa luugado kala duwan myta.com labadaba desktop (geeska sare ee shabakadda) iyo moobiilka gacanta (hoos u dhigga menu).



FARES

IMPORTANT:

If paying in cash, use exact change drivers cannot make change.

NON-

		RUSH	RUSH
	Local Fare	\$2.00	\$2.50
ADULTS	Express Fare	\$2.50	\$3.25
SENIORS (65+)	Local Fare	\$1.00	\$2.50
and YOUTH (6-12)	Express Fare	\$1.00	\$3.25
LIMITED MOBILITY (must be qualified*)		\$1.00	\$1.00
CHILDREN** and VETERANS***	d	Free	Free

Rush Hour: Monday-Friday approximately 6-9 ам. 3-6:30 рм

Rush hours for specific routes are designated on pocket schedules.

*Qualification determined by Minnesota Driver's License. State ID with an "L" endorsement. Metro Mobility Card or Metro Transit ID card. Medicare cards are valid during non-rush hour trips.

**Limit three per adult, children age 5 and under

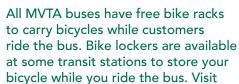
***Service Connected or "SC" ID issued by the U.S. Department of Veteran's Affairs must be shown.

GENERAL INFO

Holiday Service

MVTA often operates with a reduced schedule on holidays and holiday weeks. For reduced schedule information, visit myta.com or call **952-882-7500.** Sign up for route alerts at mvta.com.

Bicycle Information



mvta.com or call 952-882-7500 for

locker locations and more information.

Connections 🖵 🗢 🖵





Customers should always alert the driver of their desire to connect to another bus route. A minimum connection time of 7-10 minutes is suggested when planning a bus route connection.

Accessibility (5)

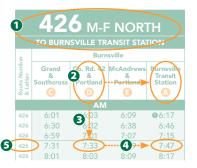


All MVTA buses are accessible to those with limited mobility either with kneeling buses, ramps or lifts. Riders should feel comfortable asking the driver to use the ramp or lift, or have the bus "kneel" if necessary.

Schedules subject to change and may be affected by traffic and weather conditions.

READING A SCHEDULE

- 1 Find the timetable for the correct day of week and direction of travel.
- 2 Find the locations (TimePoints) nearest your starting point and destination. Remember that you may get on and off the bus at transit stops between the TimePoints. The TimePoint letters ((1)) provide a reference to the locations on
- **3** Read down from the TimePoints to see times when buses serve those locations.
- 4 Read the times across from left to right to see when the bus will reach other locations. Each row of times from left to right represents a single bus trip.
- **6** Refer to Route Number and Letter to ensure you catch the correct bus.



Track real-time bus information with the free RideMVTA app Search "Ride MVTA" on the Google Play Store or the Apple App Store to download the free app.

HOW TO RIDE

Plan!

Use MVTA's Online Trip Planner, located on our homepage, mvta.com

Call the MVTA customer service phone line at **952-882-7500.**

Download the free *Ride MVTA* app at Google Play or the App Store for real-time bus location and trip planning information.

Pav!

IMPORTANT: If paying in cash, use exact change - drivers cannot make change.

Insert cash and/or coins into the fare box located at the front of the bus when you board the bus (pay when exiting southbound express buses).

When using a Go-To Card or preloaded fare card, simply touch the card to the reader located next to the driver when you board the bus.

When paying with cash you may request a transfer ticket from the driver at no charge that allows for 2½ hours of travel on intersecting routes. Additional fare applies when transferring from local to express service. Transfers are automatically loaded when a Go-To card is scanned.

Identify yourself: A portion of this route is a flag stop route. At any safe location designated on the map as a flag stop section, make yourself visible and wave at the bus when it arrives to make it clear to the driver that you would like to board.

When you are ready to exit:

Request your stop by pressing the signal tape or pulling the bell line near the window one block ahead (on designated stop routes, the driver will only stop at bus stop signs).

Go-To Card

Go-To Cards offer a fast and convenient way to pay transit fares. The durable, plastic card tracks cash value and 31-day passes. Simply touch the card reader with the Go-To card and the appropriate fare is deducted automatically.

Go-To Cards are rechargeable and are accepted on all regional buses and trains. To purchase or add additional funds please call 612.373.3333, visit metrotransit.org or stop by the following locations to purchase or obtain more information:

Metro Transit Stores

Ride!

Be prepared: arrive at your stop five minutes early and have your payment ready when boarding.

- MVTA Burnsville Transit Station
- Cub Foods locations



ROUTES

MONDAY - FRIDAY

No Weekend Service

Effective 9/9/2024

440 is a Local Route with stops between Apple Valley, Minneapolis, and Eagan. The bus can be flagged down at safe locations on part of the route. Refer to the map inside for details.

APPLE VALLEY

Minnesota 700

Palomino Hills Park & Ride

P Apple Valley Transit Station

EAGAN

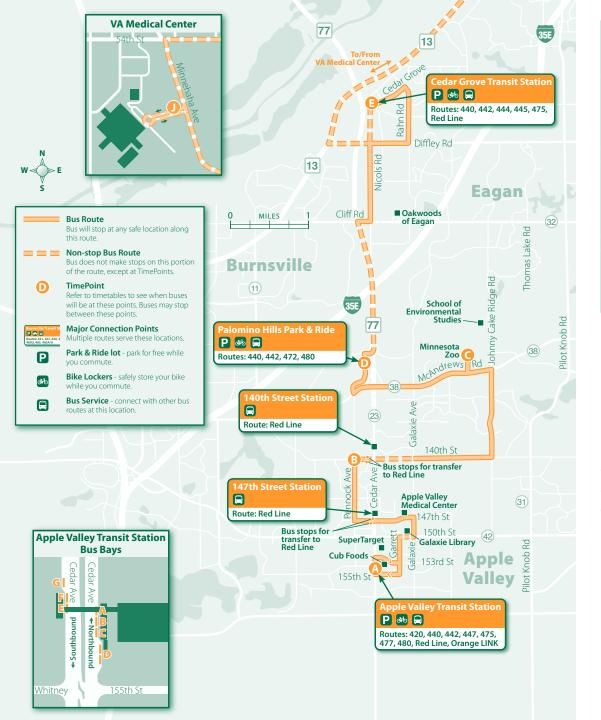
P Cedar Grove Transit Station

MINNEAPOLIS

VA Medical Center



mvta.com 952-882-7500



440 MONDAY - FRIDAY NORTH

FROM APPLE VALLEY & EAGAN TO VA MEDICAL CENTER

<u>.</u>	Apple Valley				Eagan	Minneapolis		
⊒ <u>k</u>	Apple Valley Transit Station	140th St & Pennock Ave	Minnesota Zoo	Palomino Hills Park & Ride	Cedar Grove Tran- sit Station	VA Medical Center		
Route & Lette	A	B	G	D	(3)	0		
AM								
440V	6:01	6:10		6:26	6:39	6:57		
440V	6:31	6:40		6:56	7:09	7:27		
440V	7:02	7:11		7:27	7:40	7:58		
440V	7:31	7:40		7:56	8:09	8:27		
440Z	8:33	8:42	8:52	9:00	9:11			
440Z	10:32	10:41	10:51	10:59	11:10			
PM								
440Z	12:32	12:41	12:51	12:59	1:10			
440Z	2:32	2:41	2:51	2:59	3:10			
440Z	3:32	3:41	3:51	3:59	4:10			
440	5:34	5:43		5:59	6:10			
440	7:34	7:43		7:59	8:10			

Shaded trips indicate rush-hour fares

Route 440 uses Bay C at Apple Valley Transit Station

440 MONDAY - FRIDAY SOUTH

<u>-</u>	Minneapolis	Eagan Apple Valley				
ute Number Letter	VA Medical Center	Cedar Grove Tran- sit Station	Palomino Hills Park & Ride	Minnesota Zoo	140th St & Pennock Ave	Apple Valley Transit Station
Route & Lett	•	(3)	D	G	B	A
			AM			
440Z		7:48	7:59	8:06	8:15	8:28
440Z		8:48	8:59	9:06	9:15	9:28
440Z		9:48	9:59	10:06	10:15	10:28
440Z		11:48	11:59	12:06	12:15	12:28
			PM			
440Z		1:48	1:59	2:06	2:15	2:28
440Z		3:48	3:59	4:06	4:15	4:28
440V	4:01	4:21	4:35		4:48	5:03
440V	4:31	4:51	5:05		5:18	5:33
440V	5:01	5:21	5:35		5:48	6:03
440Z	5:31	5:51	6:05		6:18	6:33

Shaded trips indicate rush-hour fares

6:48

Route 440 uses Bay C at Apple Valley Transit Station

6:59

Park & Ride Lots

APPLE VALLEY

Apple Valley Transit Station

15450 Cedar Ave. S. Routes: 420, 440, 442, 447, 475, 477, 480, Red Line, Orange LINK

Palomino Hills Park & Ride

Palomino Dr. and Pennock Ave. Routes: 440, 442, 472R, 480

EAGAN

Cedar Grove Transit Station

Nicols Rd & Cedar Grove Pkwv. Routes: 440, 442, 444, 445, 475, Red Line

NOTES:

Riders may connect to these routes at Cedar Grove Transit Station: 440. 442, 444, 445, 475, Red Line.

440

Apple Valley Transit Station:

Route 440 serves bay C.

HOLIDAY SERVICE

MVTA often operates with a reduced schedule on holidays and holiday weeks. For reduced schedule information, visit mvta.com or call 952-882-7500.

Track real-time bus information with the free RideMVTA app

7:12

7:25

Search "Ride MVTA" on the Google Play Store or the Apple App Store to download the free app.

Bus Stop Locations

NORTHBOUND:

Apple Valley Transitway Station NB 153 St at Office Max SE corner (Target/Best Buy) Garrett Av at 153 St NE corner (opp Post Office) Garrett Av at Co Rd 42 SE corner Galaxie Av at Co Rd 42 NE corner 147 St at Garrett Av N corner 147 St at Glazier Av (W) N corner 147 St at Cedar Av NW corner 147 St at Pennock Av NE corner Pennock Av at 145 St SE corner Pennock Av at 142 St SE corner Pennock Av at 140 St SE corner 140 St at Granite Av SW corner 140 St at Galaxie Av SE corner 140 St at Fountain Av/Fleetwood Av S corn 140 St at Flagstaff SW corner Johnny Cake Ridge Rd at 139 St SE corner Johnny Cake Ridge Rd at 134 St Ct SE corner Johnny Cake Ridge Rd at 133 St Ct SE corner 440Z Minnesota Zoo Johnny Cake Ridge Rd at Lower 134 St E corner Johnny Cake Ridge Rd at Ellice/131 St E corner Johnny Cake Ridge Rd at Falcon Ridge MS SE corner

440Z Minnesota Zoo

McAndrews Rd at Flagstaff Av NE corner McAndrews Rd at Foliage Av NE corner McAndrews Rd at Galaxie Av NW corner Pennock Av at Hamburg Ct E corner Pennock Av at Palomino Hills E corner Nicols Rd at Cliff Dr NE corner Nicols Rd at Cliffhill Ln SE corner Nicols Rd at Shale Ln SE corner Nicols Rd at Marble Ln SE corner Diffley Rd at Nicols Rd SE corner Diffley Rd at Moonstone Dr SW corner Rahn Rd at Boulder Ct Apts (N) SE corner Rahn Rd at Carnelian Ln SE corner Rahn Rd at Valley View (N) E corner Cedar Grove Pkwy at The Rown Cedar Grove Transit Station

McAndrews Rd at Zoo Blvd NE corner

440V VA Medical Center at Visitors Entrance

SOUTHBOUND:

440V Veterans Dr at VA Medical Ctr Stn SW corner

Cedar Grove Transit Station Rahn Rd at Cedar Grove Pkwy SW corner Rahn Rd at Valley View Dr S NW corner Rahn Rd at Carnelian Ln NW corner Rahn Rd at Boulder Ct (N) W corner Diffley Rd at Topaz Dr NE corner Nicols Rd at Diffley Rd SW corner Nicols Rd at Glory Dr NW corner Nicols Rd at Cedar Ridge Cir NW corner Nicols Rd at Erin Dr (N) NW corner Nicols Rd at Cliff Dr W corner (NS Holiday) Pennock Av at Palomino Hills P&R W corner Pennock Av at 130 St NW corner McAndrews Rd at Galaxie Av SW corner McAndrews Rd at Foliage Av SW corner McAndrews Rd at Flagstaff Av S corner

McAndrews Rd at Zoo Blvd S corner Johnny Cake Ridge Rd at Falcon Ridge Trl NW corner Johnny Cake Ridge Rd at Ellice Trl NW corner Johnny Cake Ridge Rd at Lower 134 St NW corner Johnny Cake Ridge Rd at 133 St Ct W corner Johnny Cake Ridge Rd at 134 St NW corner Johnny Cake Ridge Rd at Farmington Wy NW corner Johnny Cake Ridge Rd at 140 St NW corner 140 St at Flagstaff Av NE corner 140 St at Fountain Av NE corner 140 St at Galaxie Av NE corner 140 St at Granite Av N corner Pennock Av at 140 St SW corner Pennock Av at 142 St NW corner Pennock Av at 145 St NW corner Pennock Av at 146 St NW corner 147 St at Pennock Av SE corner 147 St at Glenda Dr SW corner 147 St at Glazier Av SE corner 147 St at Garrett Av SW corner Galaxie Av at Dakota County NW corner (NS) Garrett Av at 151 St NW corner Garrett Av at 153 St NW corner (Post Office)

Apple Valley Transitway Station SB